

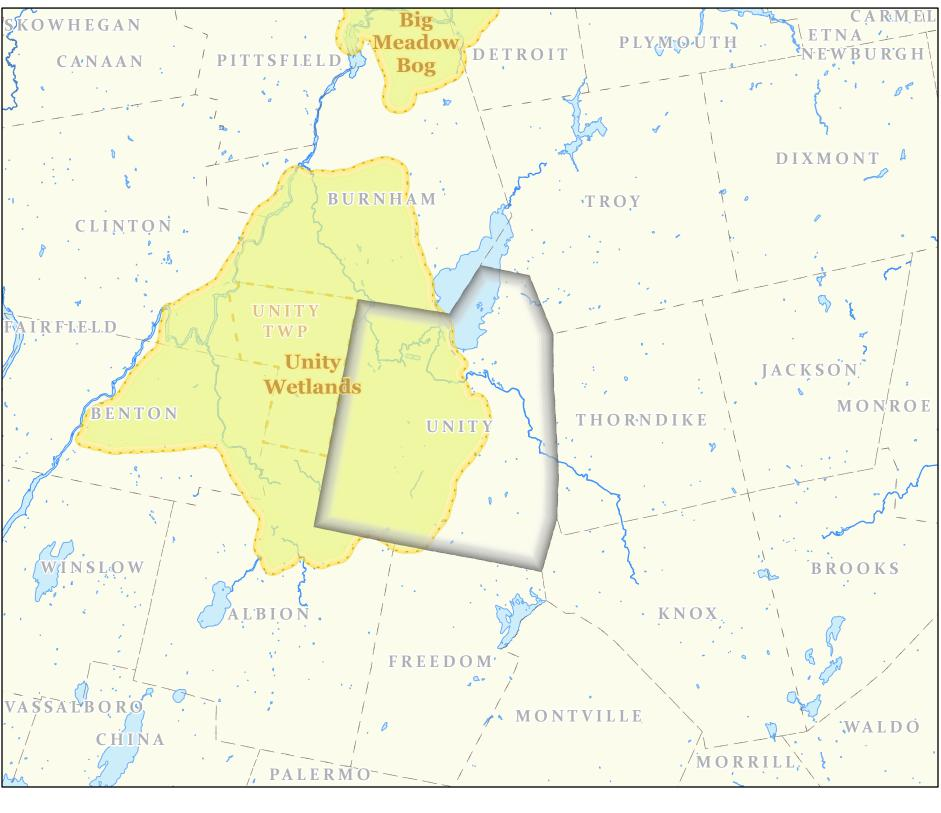


equips Maine communities, landowners, and conservation partners with tools to protect, restore, and connect important habitats and ecosystems in a changing climate.



This map is nonregulatory and is intended for planning purposes only





TOWNSHIP BOUNDARIES ME Office of GIS (2021) IMPERVIOUS CCAP NOAA impervious land cover (2022) HYDROLOGY US Geological Survey (2016)



## Beginning with Habitat (BwH)

www.beginningwithhabitat.org

## Unity



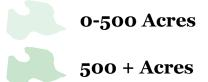
**Organized Towns** 

Focus Areas of Statewide Ecological Significance

Maine Stream Habitat Viewer Road

## Habitat Blocks

Comprehensive Plan Review Criteria Rule (DACF Chapter 208) requires blocks >500 acres be considered important natural resources for town comprehensive planning.





**Development Buffer** 

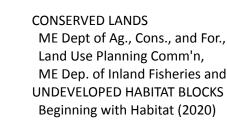


**Conserved Lands** Fee and Easement Conservation Land



Statewide Ecological Signficance

Explore more Focus Areas on the BwH Map Viewer



FOCUS AREAS & HABITAT CONNECTORS Beginning with Habitat (2023) MAINE STREAM HABITAT VIEWER CROSSINGS ME Dep. of Inland Fisheries and Wildlife (2024) ME Dep. of Inland Fisheries and Wildlife (2022)



Supported in part by Maine Outdoor Heritage Fund lottery ticket sales

Department of Inlana Fisheries & Wildlife April 2025

